



and monitoring









Built-up



Copernicus Emergency Management Service

What's New in EFAS? CEMS-Flood User Corner

**EFAS Annual Meeting 2022** 





Presented by Karen O'Regan 27 09 2022



Search

Search

\*

About

Products

Data access

Collaborate

News and events

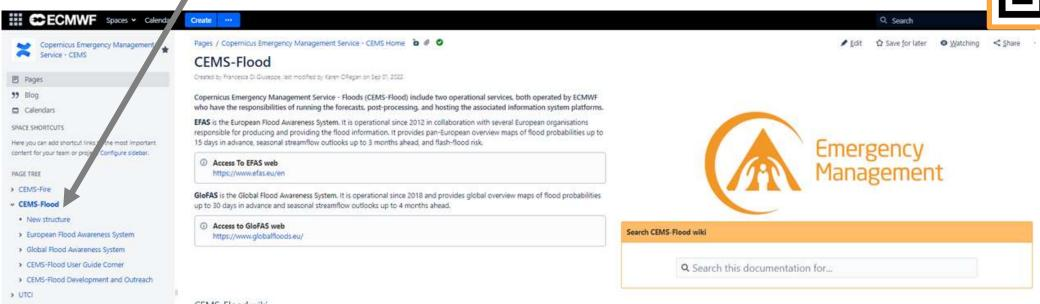
Resources

Training

Notifications

EFAS Wiki

## https://confluence.ecmwf.int/display/CEMS/CEMS-Flood



#### CEMS-Flood wiki

The CEMS-Flood wiki is split into three main branches, which you can see 'page trees' for below. The pages describe the main CEMS-Floods products and services, including product descriptions, system versioning, and data access.

- European Flood Awareness System: For information related specifically to the EFAS system, its detailed documentation and product descriptions, etc.
- . Global Flood Awareness System: For information related specifically to the GloFAS system, its detailed documentation and product descriptions, etc.
- CEMS-Flood User Guide Corner: Hosts various user guides relating to the CEMS-Flood services including: EFAS, GloFAS, and Data user guides. Documentation in the 'CEMS-Flood Data User Guide' covers information that is not EFAS/GloFAS specific including: data availability, data structures/formats, data access, how to work with our data, and user support information.

There is an additional branch of the wiki relating to CEMS-Flood Development and Outreach, where you can find out more on our publications, studies, and webinars.

### European Flood Awareness System: Browse by content

### Expand all Collapse all

- · EFAS models and procedures
- > EFAS meterological forcing and land surface data
- . EFAS hydrological forecasting chain
- EFAS hydrological model

### Global Flood Awareness System: Browse by content

### Expand all Collapse all

- GloFAS models and procedures
- > GloFAS meteorological forcings
- GloFAS hydrological models
- GloFAS medium-range forecasting

#### CEMS-Flood User Guide Corner; Browse by content

### Expand all Collapse all

- placeholder EFAS User Guide
- placeholder GloFAS User Guide
- CEMS-Flood Data User Guide
- CEMS-Flood Terminology





## EFAS documentation updates

# **Reporting Points**

Introducing the purple points and probability persistence

Indicates 1-in-20 year/severe flood signals

### Changes made to:

- Dynamic reporting points algorithm
- Reporting point thresholds





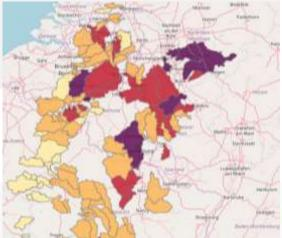
## **TAMIR**

Implemented in September 2022

4 new flash flood products:

- Catchment summaries
- Impacts Forecasts
- Past 24-h precipitation
- Total Precipitation 80th Percentile







## More EFAS v4.5 updates

# **Post Processing**


Recalibration of post processing stations

Increased temporal resolution of bias-adjusted method - 24 hours to 6 hours

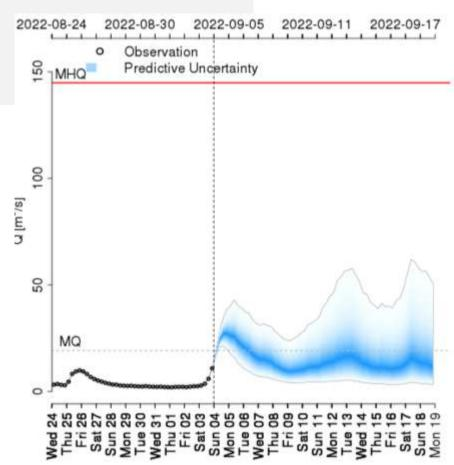
Access to PP forecast via SOS: <a href="https://confluence.ecmwf.int/x/DZzGDg">https://confluence.ecmwf.int/x/DZzGDg</a>



Please take some time to complete pre-workshop questionnaire!









Management

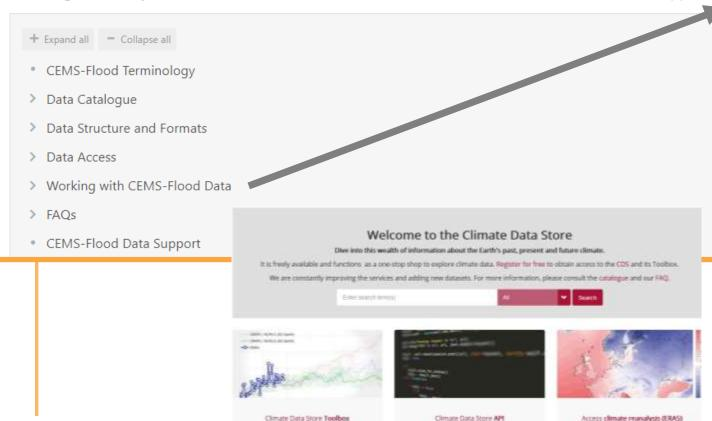
## CEMS-Flood User Guide Corner

## https://confluence.ecmwf.int/display/CEMS/CEMS-Flood+User+Guide+Corner

### **CEMS-Flood Data User Guide**

Created by Karen ORegan, last modified on Aug 16, 2022

The CEMS-Flood Service User Guide provides documentation relevant for both EFAS and GloFAS services, including availability of data, how to access and work with the data, and how to access further support.





### Open a GRIB file

```
In [1]: import xarray as xr
In [2]: ds = xr.open_dataset('download.grib',engine='cfgrib')
In [3]: ds
Out[4]:
<xarray.Dataset>
Dimensions:
                (latitude: 1500, longitude: 3600, step: 3, time: 3)
Coordinates:
   number
               int64 ...
               (time) datetime64[ns] 2019-12-01 2019-12-02 2019-12-03
 * time
  * step
               (step) timedelta64[ns] 1 days 2 days 3 days
   surface
               int64 ...
  * latitude
               (latitude) float64 89.95 89.85 89.75 ... -59.75 -59.85 -59.95
  * longitude
                (longitude) float64 -179.9 -179.8 -179.8 ... 179.7 179.8 179.9
   valid time
               (time, step) datetime64[ns] ...
Data variables:
   dis24
               (time, step, latitude, longitude) float32 ...
Attributes:
   GRIB_edition:
   GRIB centre:
                             ecmf
   GRIB centreDescription:
                            European Centre for Medium-Range Weather Forecasts
   GRIB_subCentre:
   Conventions:
                             CF-1.7
   institution:
                             European Centre for Medium-Range Weather Forecasts
   history:
                             2021-02-11T11:00:21 GRIB to CDM+CF via cfgrib-0....
```



## CEMS-Flood User Corner

## 3.2 EFAS Map Viewer

Skapad av nina bosshard, senast ändrad alldeles nyss

The Map Viewer of the EFAS Information System (EFAS-IS) is the main source of information for use real-time forecasts can only be accessed by registered users.

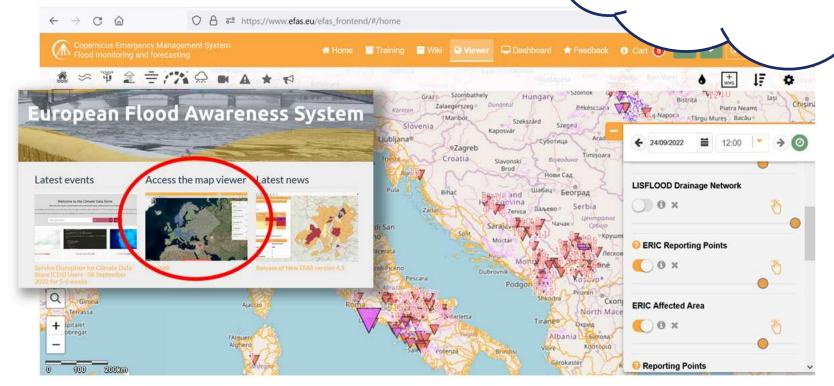
After selecting to access the EFAS map viewer, the user will be able to access various data and inform Details on the products can also be found in here.

New user guides to come from DISS, METEO & HYDRO

▼ CEMS-Flood User Guide Corner

### EFAS User Guide

- > 1 Background
- · 2 EFAS products overview
- > 3 EFAS interface
- > 4 Hands-on guide for EFAS partners
- > 5 EFAS resources
- 6 Contributing to EFAS
- 7 FAQ in EFAS
- 8 EFAS Glossary



https://efascom.smhi.se/confluence/display/ECM/Updating+the+CEMS-Flood+Wiki+pages+on+ECMWF+Confluence





Questions to: Karen.ORegan@ecmwf.int





