

# EFAS Annual Meeting 2022

### **EFASNext**

Cinzia Mazzetti – EFAS COMP @ ECMWF cinzia.mazzetti@ecmwf.int









# WHAT'S EFASNext?

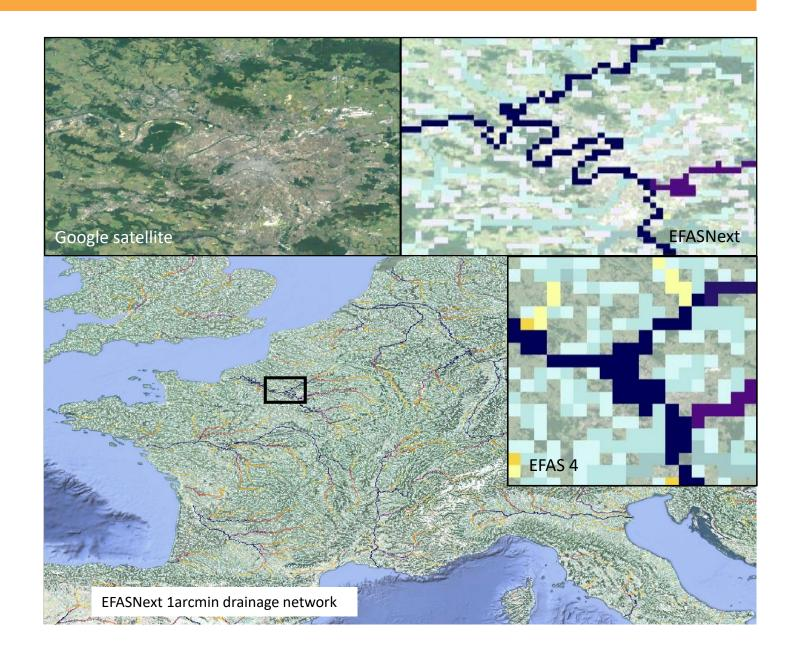
Drainage network

New datasets

1 arcmin spatial resolution Soil hydraulic properties

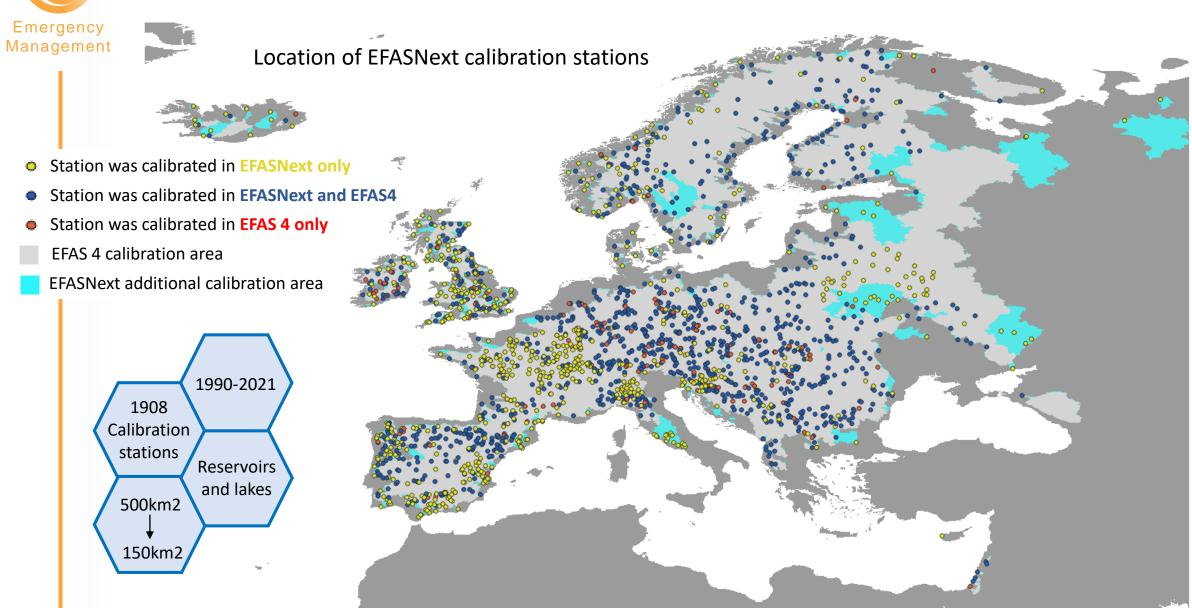
Static maps
Improving small basins

x 14 model grid cells



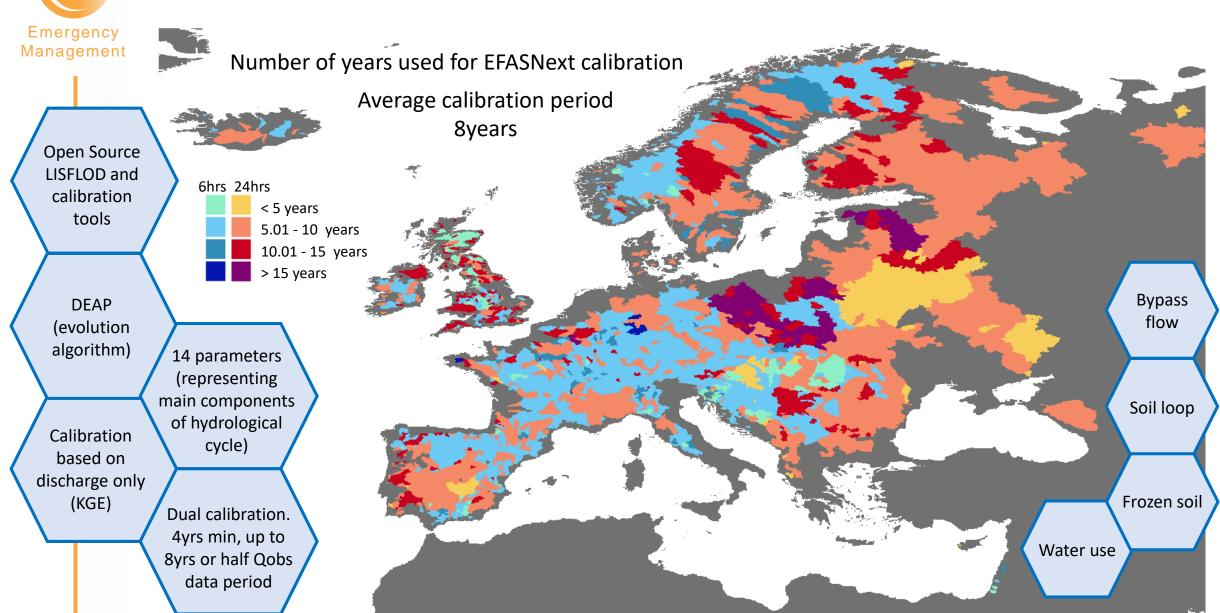


### A KM-SCALE EFAS CALIBRATION



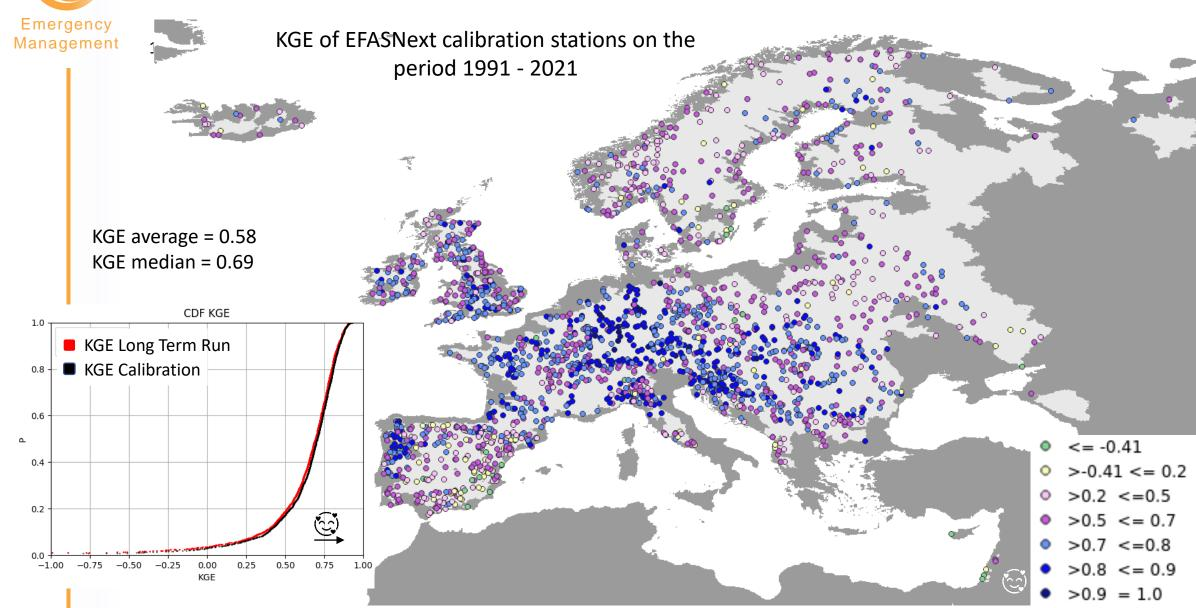
# Emergana

## LISFLOOD AND THE CALIBRATION SUITE

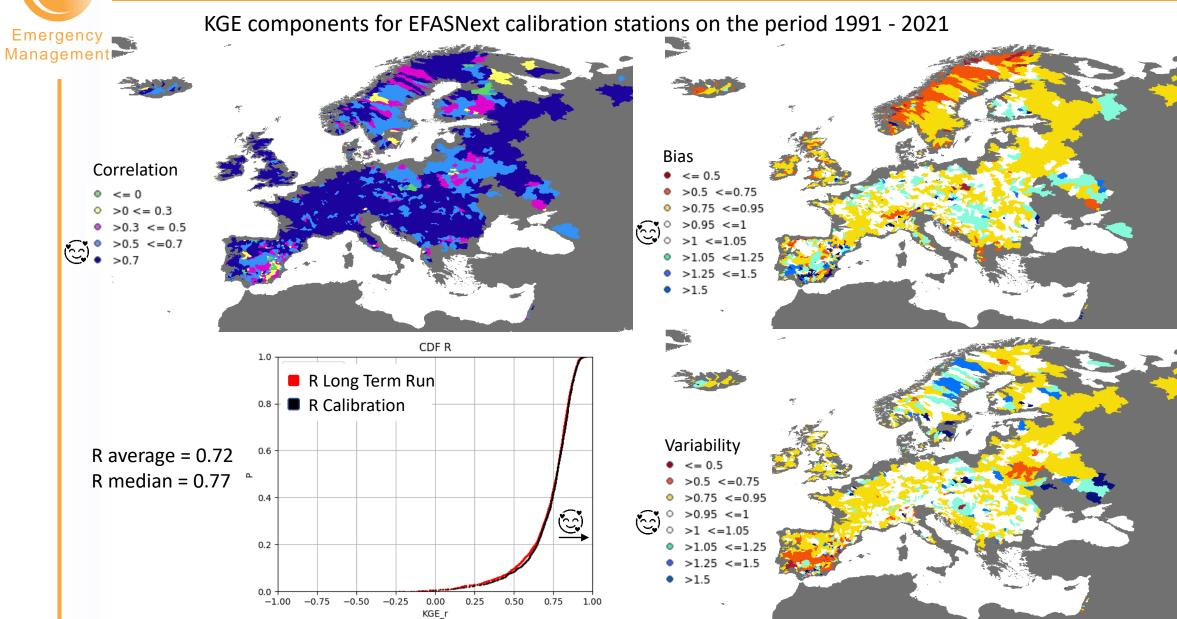




### HYDROLOGICAL MODEL PERFORMANCE (Long Term Run)

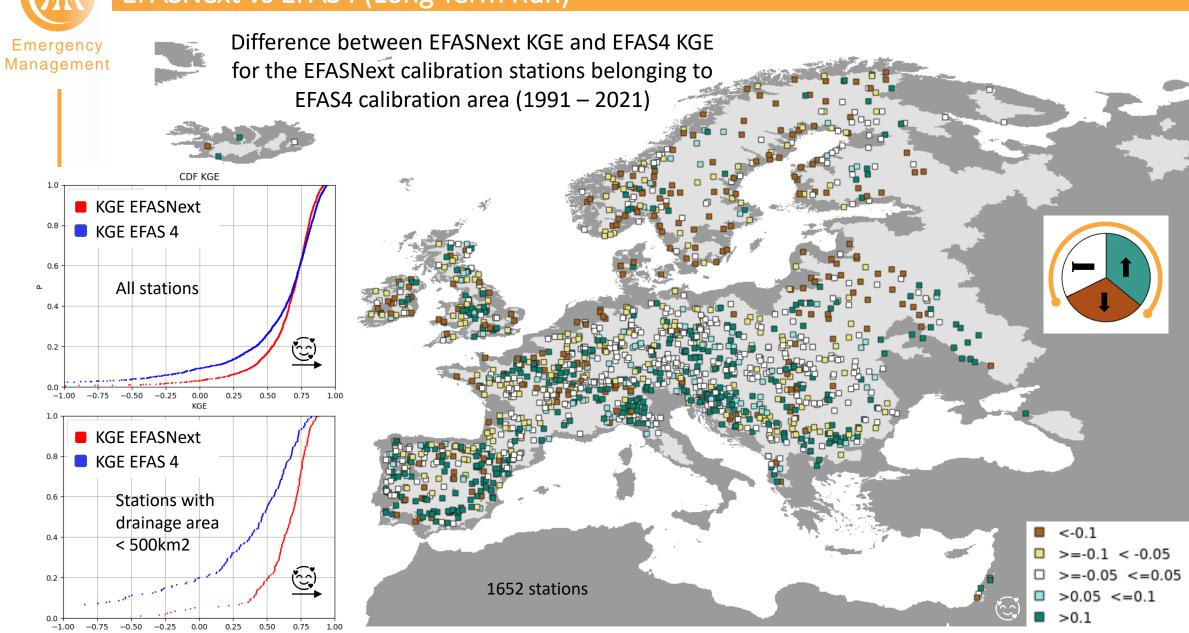


### HYDROLOGICAL MODEL PERFORMANCE (Long Term Run)

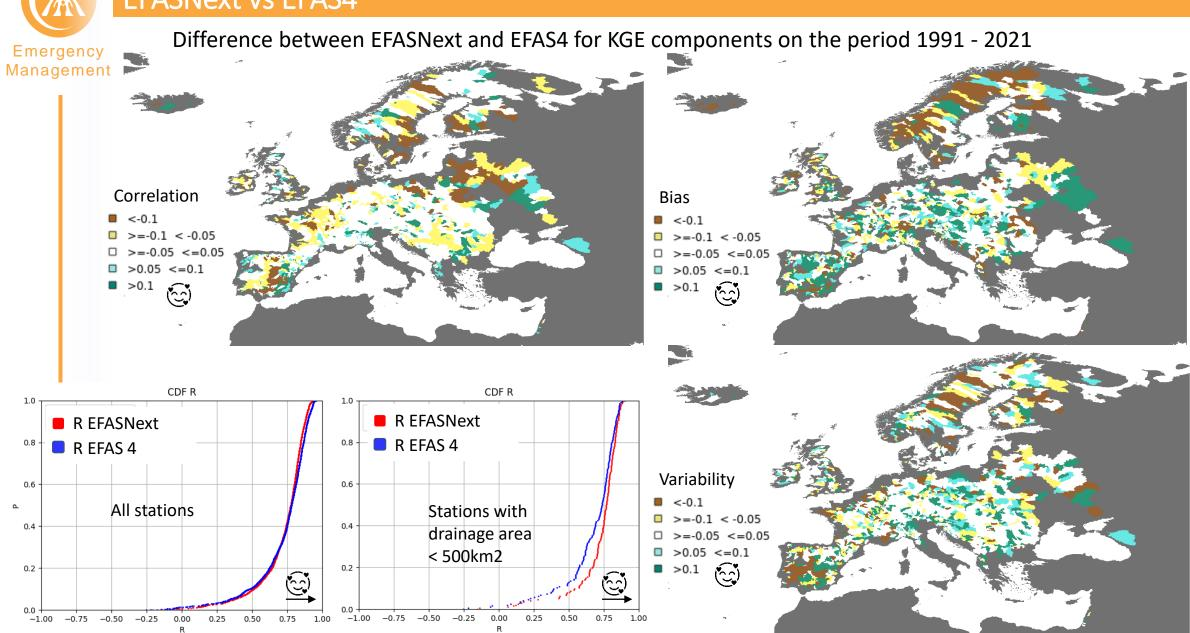




### EFASNext vs EFAS4 (Long Term Run)

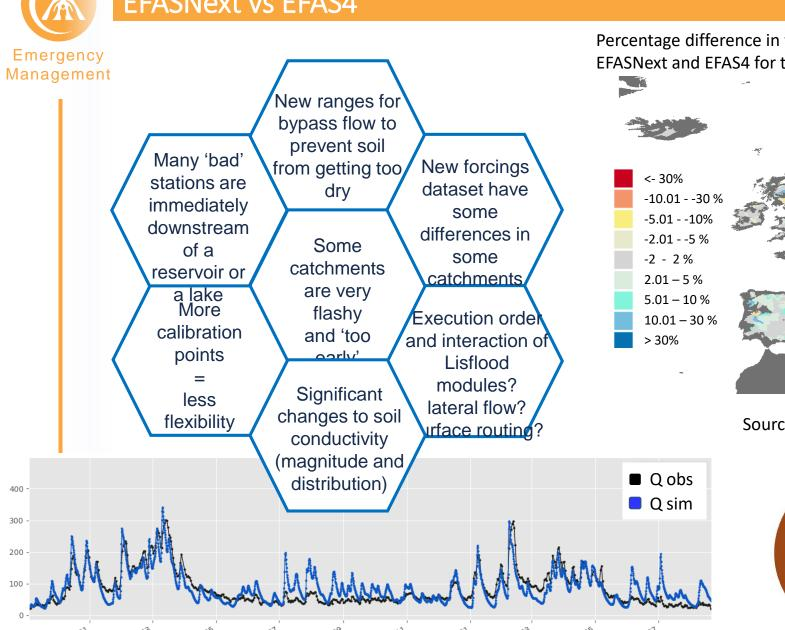


### **EFASNext vs EFAS4**

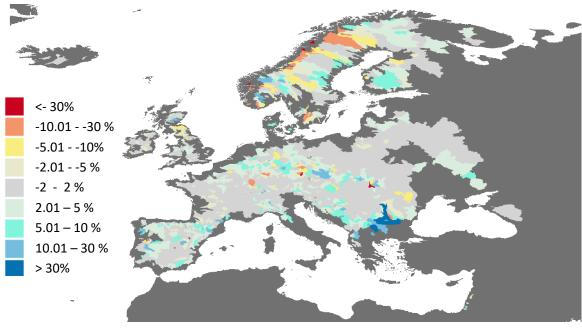




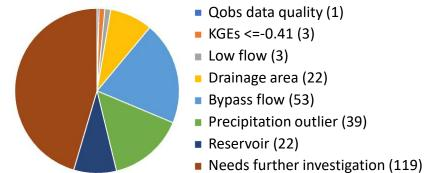
### **EFASNext vs EFAS4**



Percentage difference in the total accumulated precipitation between EFASNext and EFAS4 for the calibration inter-catchments (1990–2017).



Source of KGE degradation for the "worst" 262 stations (KGE difference > 0.1)



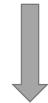


### WHAT'S NEXT?

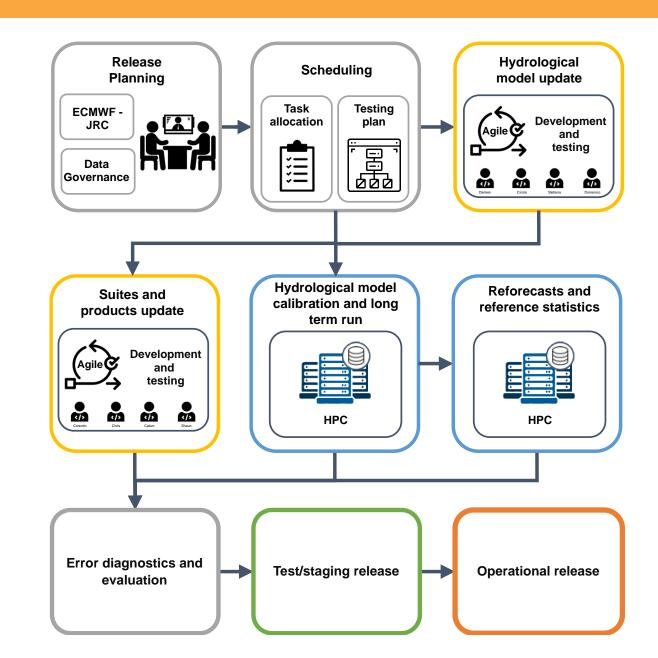
Q2/2019 -> Q3/2022



Q2/2022 -> Q1/2023



Targeting Q2 /2023





# Thank you!



https://github.com/ec-jrc/lisflood-code

https://github.com/ec-jrc/lisflood-lisvap

https://github.com/ec-jrc/lisflood-utilities

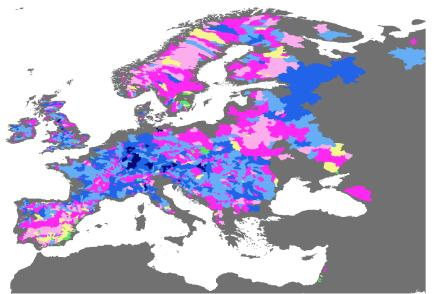
https://github.com/ec-jrc/lisflood-usecases

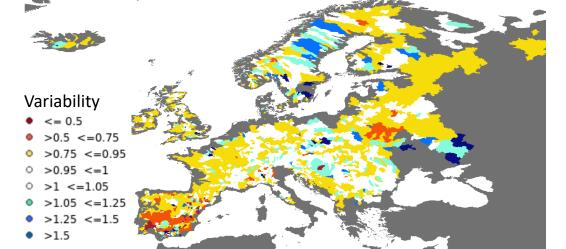
https://github.com/ec-jrc/lisflood-calibration



### KGE

- <= -0.41</p>
- >-0.41 <= 0.2</p>
- >0.2 <=0.5
- >0.5 <= 0.7</p>
- >0.7 <=0.8</p>
- >0.8 <= 0.9</p>
- >0.9 = 1.0

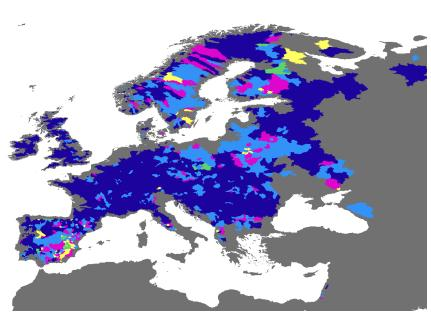






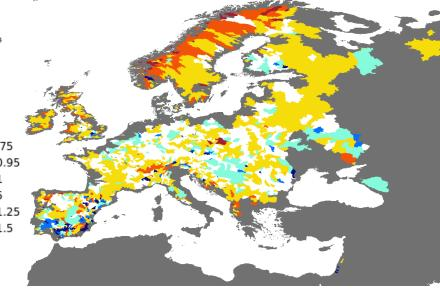
### Correlation

- <= 0
- o >0 <= 0.3
- >0.3 <= 0.5</p>
- >0.5 <=0.7</p>
- >0.7





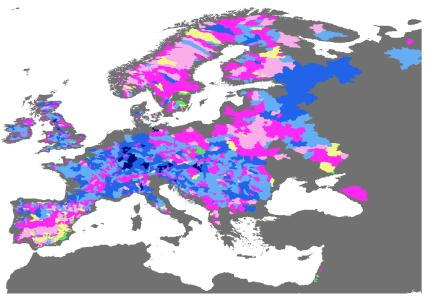
- >0.75 <=0.95</p>
- >0.95 <=1
- >1 <=1.05
- >1.05 <=1.25</p>
- >1.25 <=1.5</p>
- >1.5

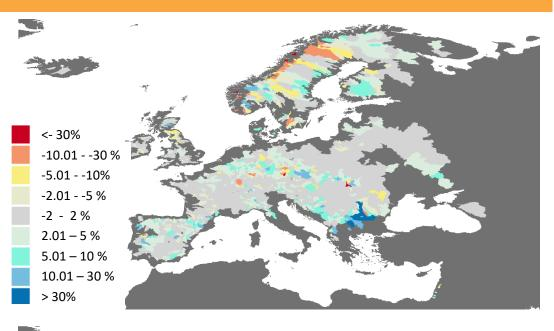




### KGE

- <= -0.41</p>
- >-0.41 <= 0.2</p>
- >0.2 <=0.5
- >0.5 <= 0.7</p>
- >0.7 <=0.8</p>
- >0.8 <= 0.9</p>
- >0.9 = 1.0

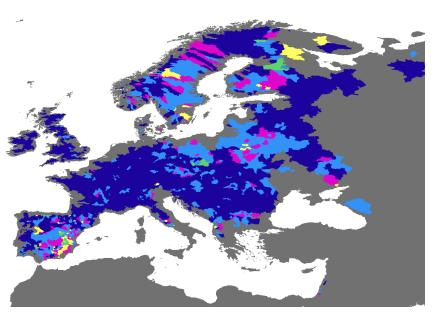







### Correlation

- <= 0
- o >0 <= 0.3
- >0.3 <= 0.5</p>
- >0.5 <=0.7</p>
- >0.7





>1.5

