





Early warning and monitoring







Exposure Mapping







CEMS - EFAS Annual Meeting 2022

EFAS Analytics and Dissemination Centre

Status of EFAS operational – experiences, issues, challenges

Assoc. Prof. Ilias Pechlivanidis (SMHI)





27 September 2022



EFAS Analytics and Dissemination Centre

– one of four Operational Centres

JRC (Joint Research Centre) is responsible for contract management of the Operational EFAS and coordinates the scientific and technical development.



The operational EFAS organization consists of four centres:

EFAS Hydrological data collection centre

A Spanish consortium consisting of REDIAM and Soologic is responsible for collecting historic and real-time discharge and water level data. And verifying the data



EFAS Meteorological data collection centre

A consortium consisting of KISTERS AG and the German Weather Service (DWD) collecting historic and real-time meteorological data across Europe.



EFAS Computational centre

The Computational centre is located at European Centre for Medium-Range Weather Forecasts (ECMWF). The centre runs the forecasts and post-processing calculations as well as the web interface of the EFAS-Information System.



EFAS Analytics and Dissemination centre

The Dissemination centre is a consortium of Swedish Meteorological and Hydrological Institute, Slovak Hydrometeorological Institute and Dutch Rijkswaterstaat. The centre analyses EFAS results on a daily basis, disseminates information to the EFAS partners, organizes user meetings and provides training.





EFAS Analytics and Dissemination Centre



For EFAS Analytics and Dissemination Centre (DISS), it is important to:

- know what YOU, as an EFAS partner, need
- know how YOU use existing information
- understand what YOU are missing in EFAS
- collect feedback in order to improve EFAS service

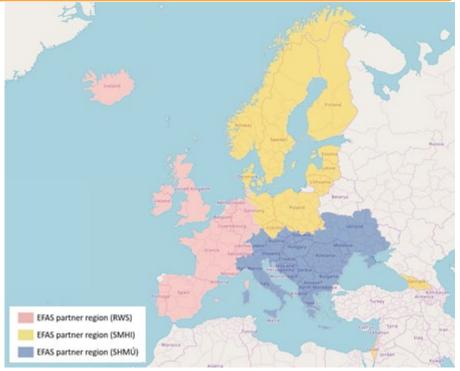
Key members of the EFAS DISS are available during this meeting. Send us an email to info@efas.eu or a message in the chat.

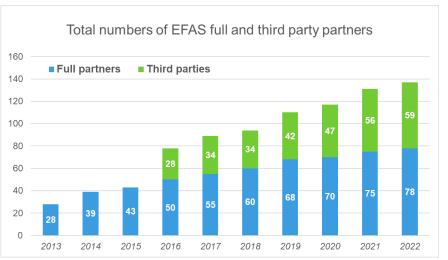


EFAS Partner network

Currently we are:

- ☐ 78 EFAS partners
 3 new since the last annual meeting:
 - o Direcció General d'Emergències i Interior, Spain
 - Landesbetrieb für Hochwasserschutz und Wasserwirtschaft Sachsen-Anhalt, Germany
 - Danish Meteorological Institute, Denmark



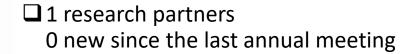


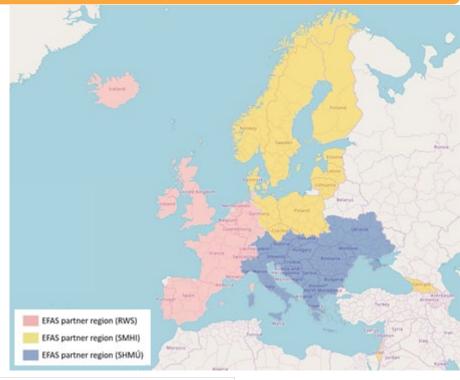


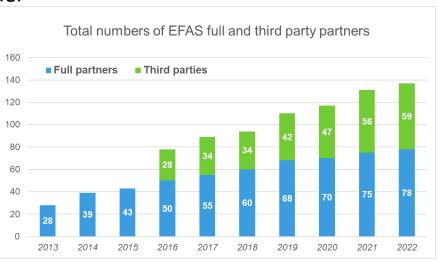
EFAS Partner network

Currently we are:

- 4 new since the last annual meeting:
 - Royal Belgian Institute for Natural Sciencesectricité de France, Belgium
 - Wasserverband Eifel-Rur / Eifel-Rur Waterboard, Germany
 - Slovak Water Management, Slovakia
 - Israel National Water Company, Israel

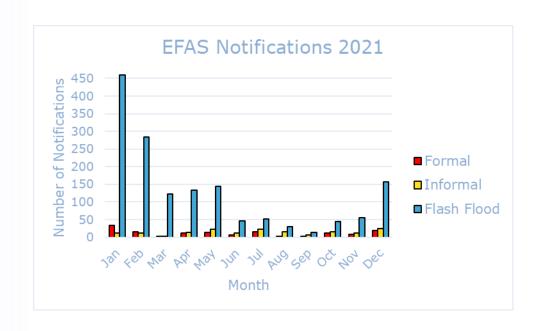


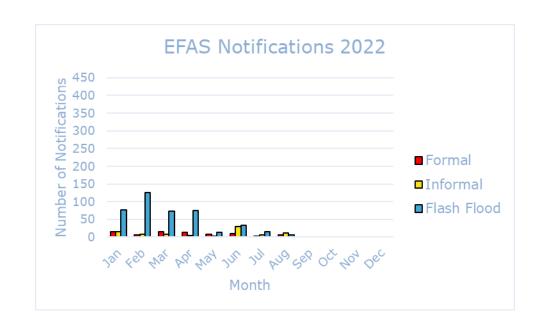






Issued notifications 2021 and 2022

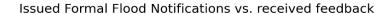


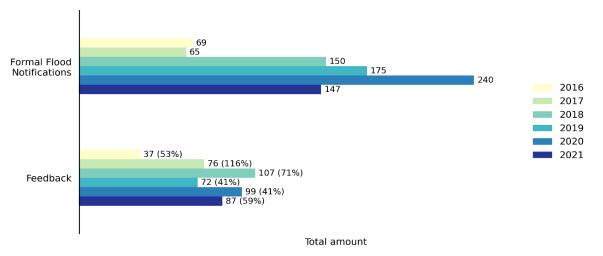


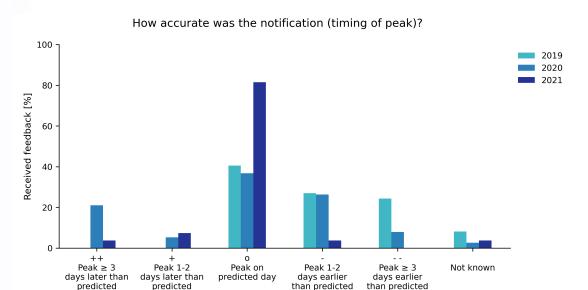
Year	Formal not.	Informal not.	Flash Flood not.
2021	147	169	1540
2022 (till Aug.)	78	87	420

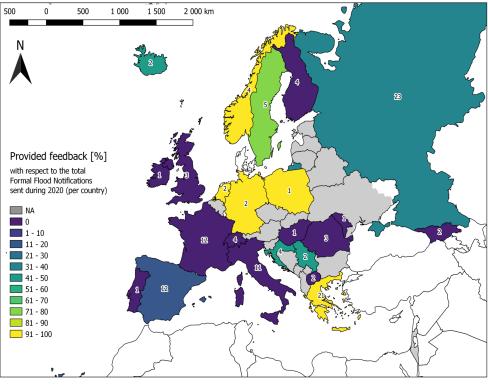


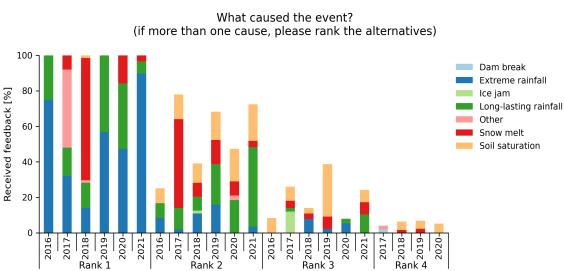
Analysis of notifications





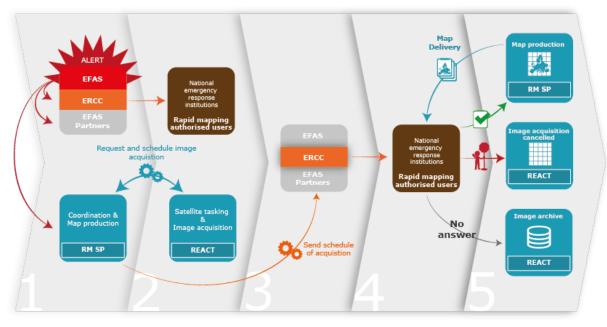




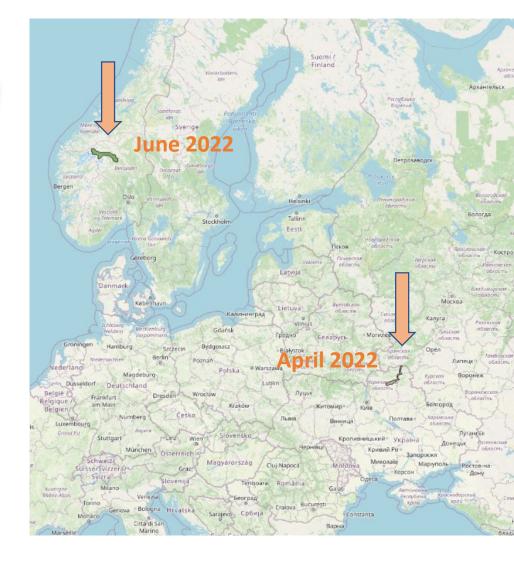




Pre-tasking requests



Country	Warning email to Rapid Mapping	Expected event peak	Lead time (days)
Norway	23/06/2022	28/06/2022	5
Ukraine	19/04/2022	23/04/2022	4
Bosnia and Herzegovina	31/03/2022	01/04/2022	1
Spain	21/03/2022	22/03/2022	1
Spain	10/12/2021	11/12/2021	1





Partner contact information

To be able to provide you, the EFAS partner, with right information, it is essential that we have the right contact information to you.

We have three sorts of contacts (all types of contact receive notifications!):

- 1. Administrative contact: A person responsible for EFAS partner agreement.
- **2. Technical contact**: A person working with the operational work, for example a forecaster. The request for feedback on our formal notifications is sent out to the technical contact.
- 3. Other contacts during events: Typically the whole group of officers, functional emails, etc.

Either check the information back home or talk to us during this annual meeting!

You can see which contacts are listed on EFAS homepage:

https://www.efas.eu/en/partners-list-0 (note that you need to be logged in)



Opportunity

All EFAS partner have the opportunity to get EFAS training from the EFAS DISS. Please contact EFAS DISS for this, info@efas.eu





Opportunity

EFAS DISS has since last annual meeting (October 2021) held two webinars:

- 1. What to do once you received an EFAS notification 15th Dec 2021
- 2. An Introduction to EFAS 14th June 2022



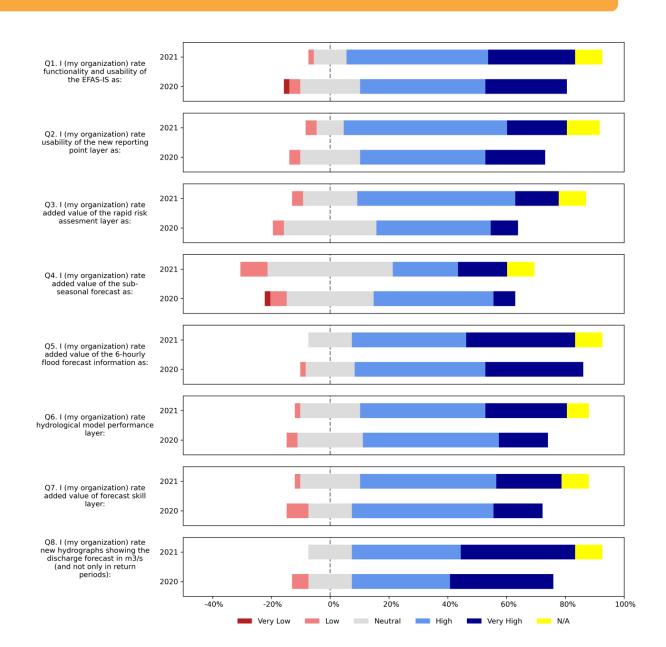
All webinars are available at www.efas.eu/webinars
Please take the opportunity to give us suggestions to webinar topics.



EFAS survey

An annual survey in order to improve EFAS service!

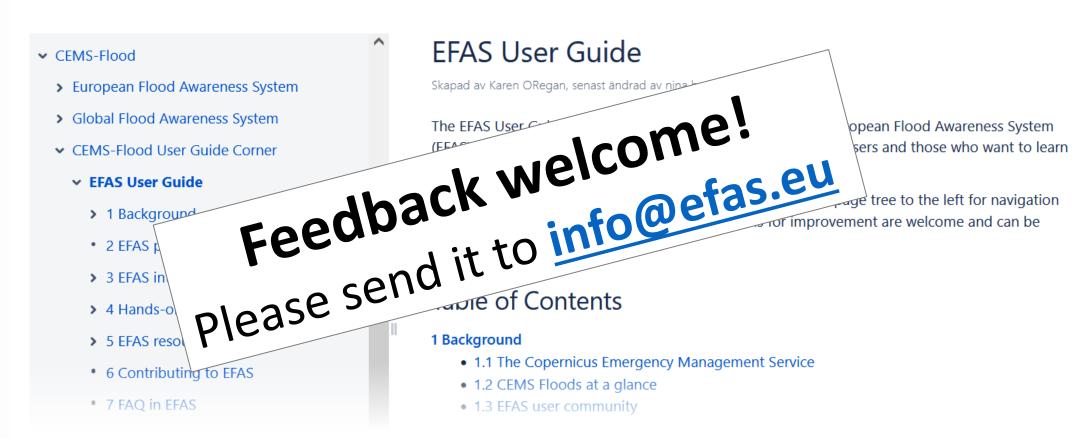
All EFAS Partners will receive a link in January 2023 and request for feedback for the entire 2022.





EFAS User Guide – NEW!

https://confluence.ecmwf.int/display/CEMS/EFAS+User+Guide





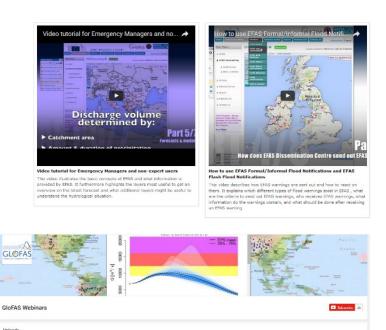
More information?

Looking for an answer to my question:

Check first under:

- the EFAS home page (a lot of methods, products and data have been documented here)
- All EFAS layers have a legend!
- Check the video tutorials on EFAS
- Attend organized webinars





If nothing helps write us an email

info@efas.eu

On-demand mapping







Early warning and monitoring







Exposure Mapping







Thank you for your attention!

Contact EFAS DISS*: info@efas.eu
*including any changes in contact details!



